Wednesday, 26 July 2017

Urban Change in the UK

Learning Objective:

• Analyse where people live in the UK



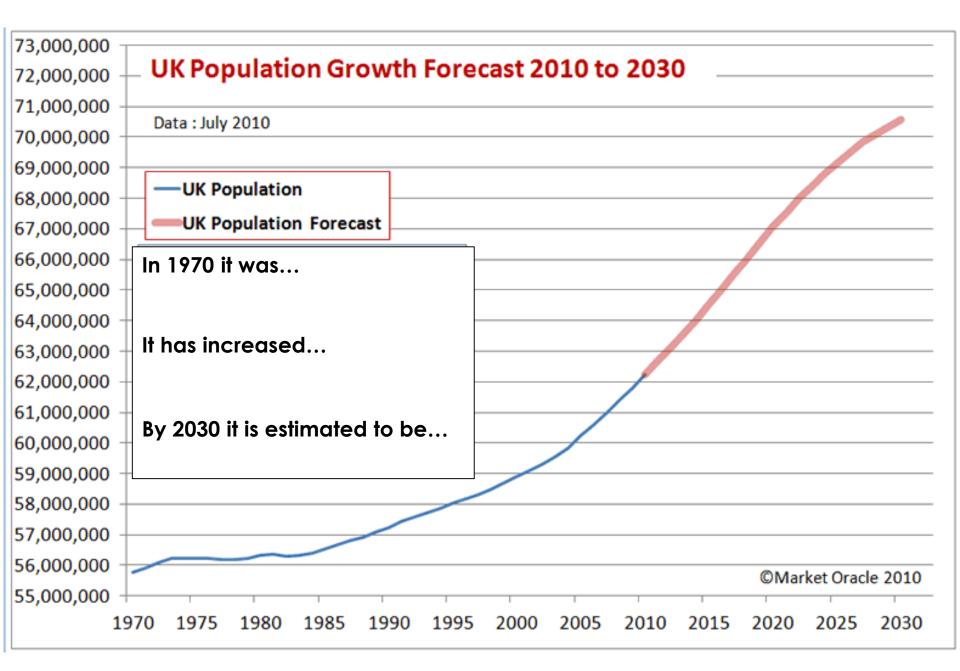


Learning Outcomes:

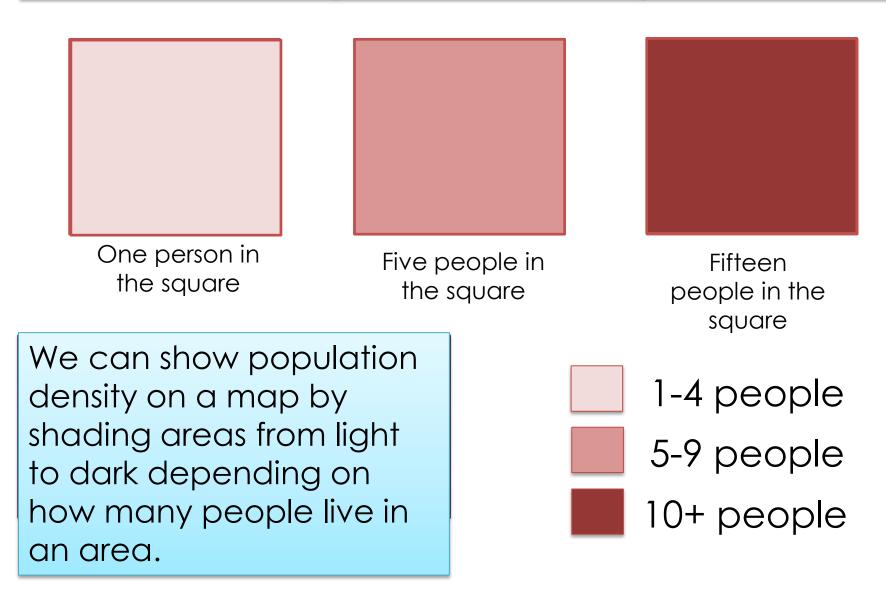
- **Describe** the population distribution of the UK
- Analyse reasons for the UK population distribution
- Predict how the UK population distribution will change







Population density











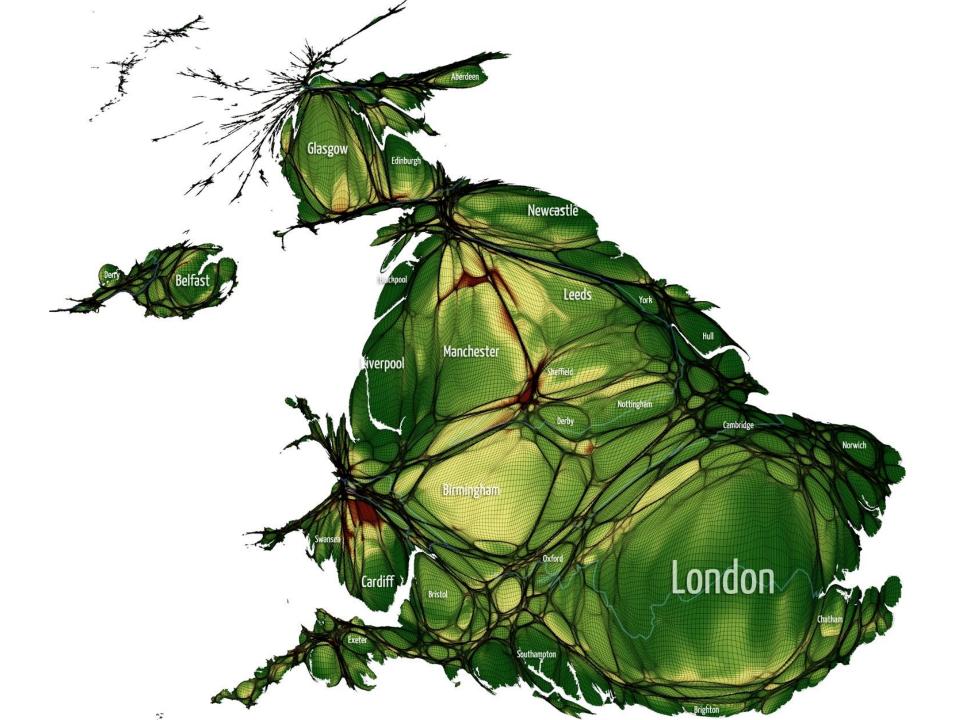
Birmingham







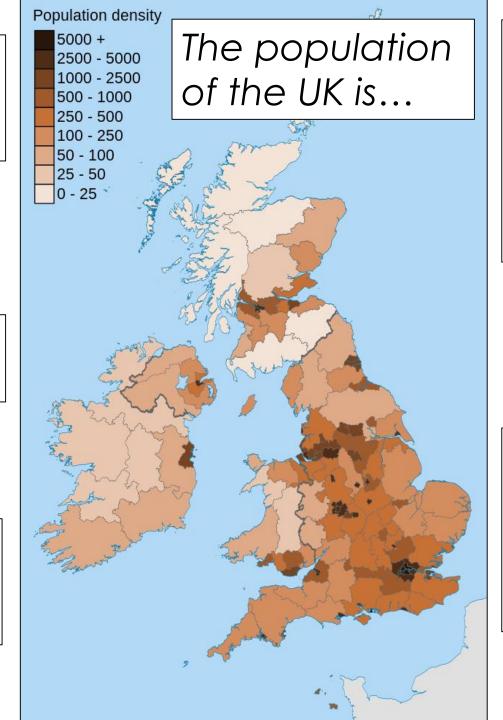
Syria



Uneven population distribution?

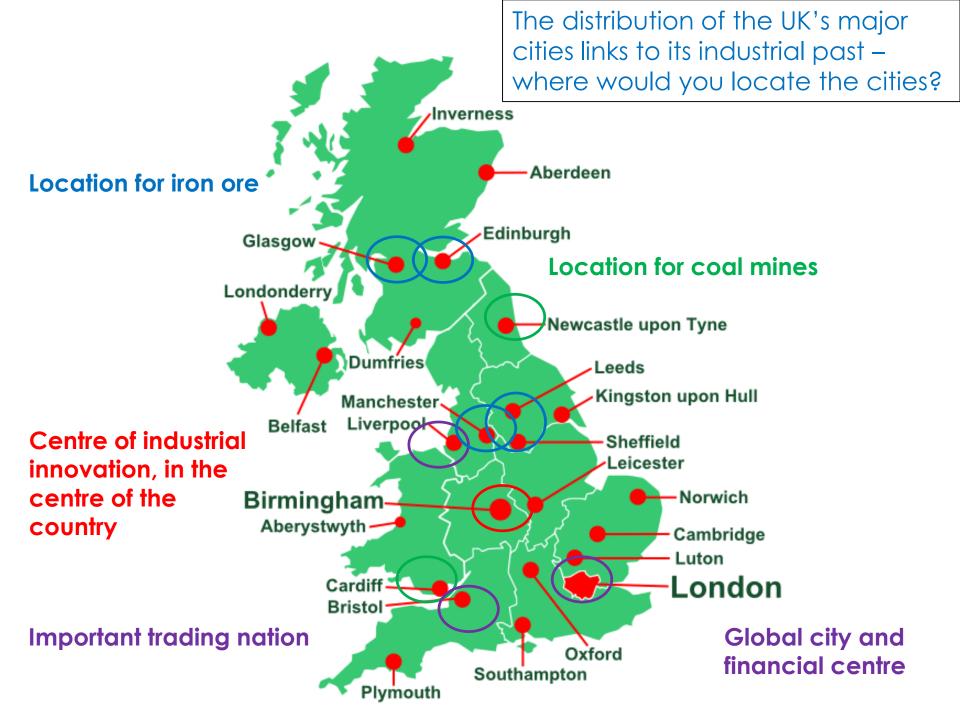
82 % live in urban areas.

1 in 4 people live in the SE of the UK.



Highland areas of **Scotland** and **Wales** are sparsely populated.

These areas are upland and have a harsher climate.



Explain how the **distribution** of population in the UK reflects both **physical** and **human** geographical factors. (6 marks)

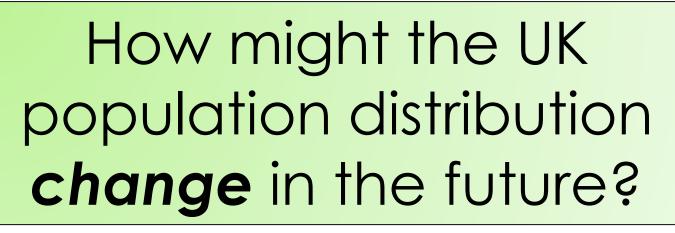
Think about:

- Why some parts of the UK are not attractive places to live in.
- Why major cities are so densely populated those inland (Birmingham) and those on the coast (Liverpool).
- Migration patterns of the last 20 years.



Why would people choose to drift towards the SE?







Only major UK city where the population has **fallen** – why?



Where might these groups of people choose to relocate and why?

